

Navajo Tribal Utility Authority

Navajo Wind Energy Feasibility Study on the Navajo Nation

Office of Energy Efficiency and Renewable Energy

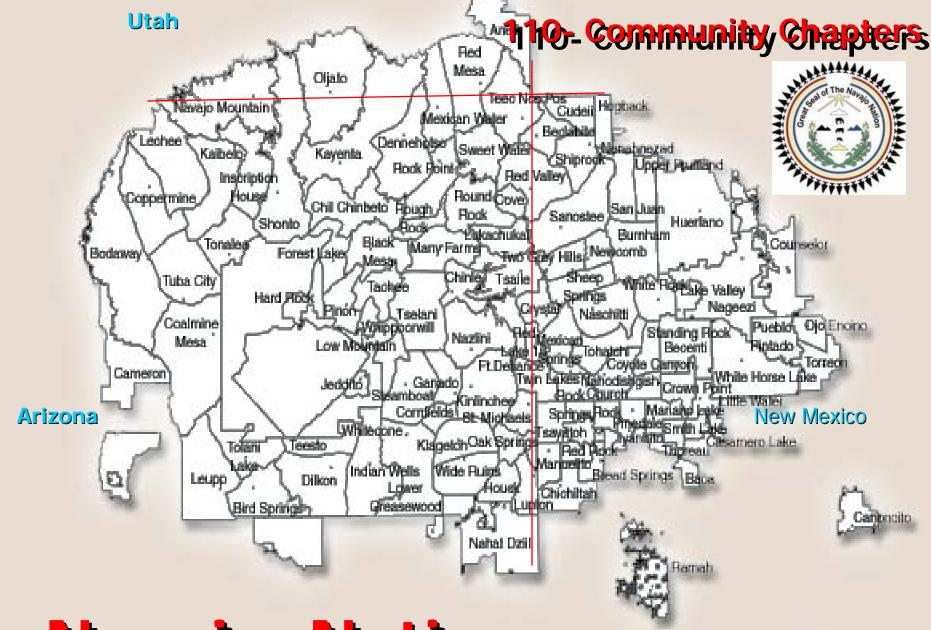
TRIBAL ENERGY PROGRAM

2007 Program Review Meeting

Denver, Colorado

November 06, 2007

Presented By: Larry Ahasteen Renewable Energy Specialist



Navajo Nation





My Hope is to provide a light in every Hogan!

1960

Phillip W. (Vance) Vanderhoff

An Enterprise of the Navajo Nation

1959-

Navajo Tribal Utility Authority was created as a tribal department under the Resources Division of the Navajo Tribe by resolution of the Tribal Council on January 22.

NTUA office was established in Shiprock with 15 employees: the City of Farmington offered assistance in setting up the operations.


Phillip W. (Vance) Vanderhoff, a non-Navajo, was named NTUA's first General Manager

NAVAJO TRIBAL UTILITY AUTHORITY-HISTORY SUMMARY



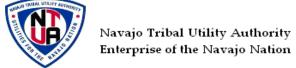
- Navajo Nation Council created
 NTUA in 1959 to provide modern
 utility services to the Navajo people.
- NTUA operates under a Plan of Operation as a non-profit Tribal Enterprise charged with providing utility services at a reasonable rates to the public.
- NTUA is governed by a
 Management Board of (7) members
 ,to direct the operation of the
 Authority.
- The Board is appointed and confirmed by the Government Services Committee.
- The Board was granted certain powers thru Section 7 of Title 21 of the Navajo Nation Code

Navajo Tribal Utility Authority



Mission

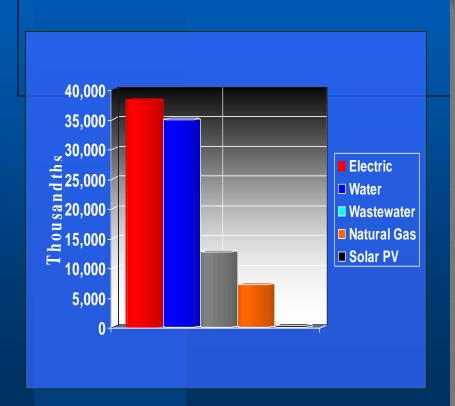
Provide electric, natural gas, water, wastewater treatment, photovoltaic and related services at competitive rates while contributing to the economy of the Navajo Nation, consistent with the improvement of the health and welfare of the residents of the Navajo Nation and the employment of the Navajo people.



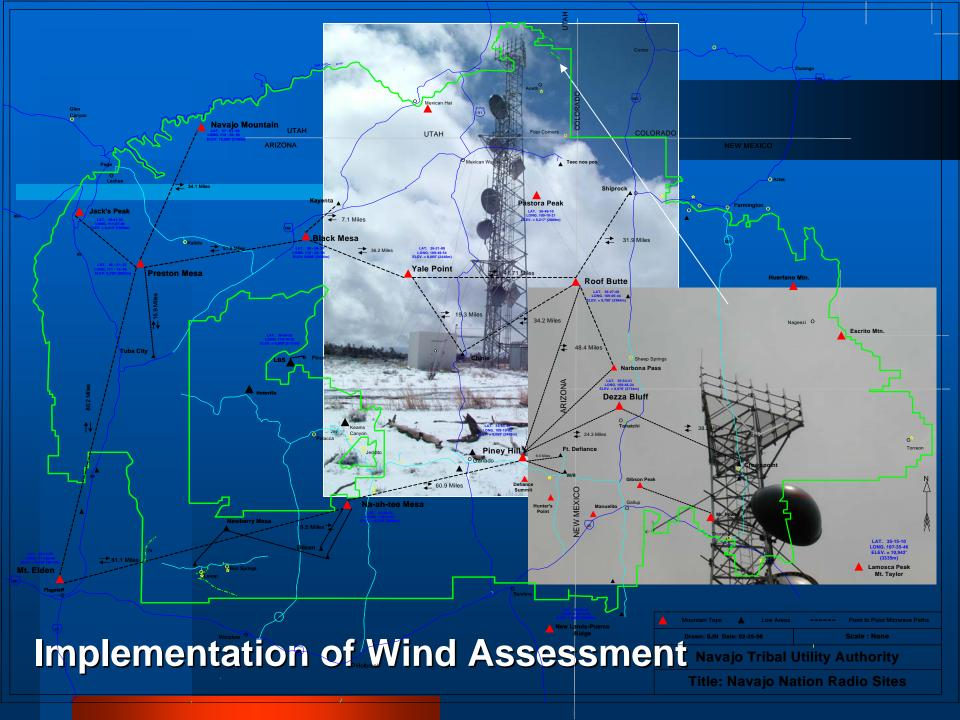
Navajo Tribal Utility Authority
Post Office Box # 170
Fort Defiance, Arizona 86504-0170

Navajo Tribal Utility Authority

NTUA provides and operates Electric, Natural Gas, Water, Wastewater and Solar PV services on the Navajo Nation in Arizona, New Mexico, and Utah



- Operates five District offices and four sub-offices.
- 38,156 electric customers
- 34,942 water customers
- 12,616 wastewater customers
- 7,225 gas customers
- 311 photovoltaic accounts
- NTUA purchases electric power and energy at wholesale from several sources.
- NTUA does not generate any electric power for its use.



Navajo Niyol (Wind) Project- Funded by Department of Energy



- NTUA and Navajo Wind Project Team will evaluate six sites.
- Wind Study will monitor and analyze tribal land within the States of Arizona and New Mexico
- Wind Project Team will coordinate all activities in reviewing and evaluating these proposed sites.
- NTUA primary objective is to evaluate the wind energy potential
- Determine if there are sufficient wind energy resources to generate electric power.



A Feasibility Study To Evaluate Wind Energy Potential on the Navajo Nation









Project Title: A Feasibility Study to Evaluate Wind

Energy Potential on the Navajo Nation

Grant period: Sept. 01, 2005 to December 31, 2007

Grant Award Number DE-FG36-05GO15180_ A000

Partners: NTUA personnel involved in this grant are: Bernice Tsosie, Right of Way Agent, Pamela Myron, Electric Engineering Secretary, Wally Chief, Acting Manager, Larry Ahasteen, Project Manager, Navajo Wind Team: Dr. Tom Acker, NAU Project Advisor, Annie Frazier, Dine CARE, Advisor, Larry Flower, NREL, Advisor, Sandra Begay Campbell, Advisor, John Gaglioti, NAU Student,

Technical Contact: Larry Ahasteen, Project Manager,

Post Office Box 170,

Fort Defiance, Arizona 86515,

Telephone Number (928) 729-6263

Total Award: \$200,000.00 (DOE)- \$35,212.00 (NTUA)



Milestone Activities

Tasks	Activities	Start Date	Completion Date
Task 1	Project coordination and leadership	9/1/05	8/31/07
Task 2	Hardware purchase	12/5/05	2/7/06
Task 3	Site specific renewable resource assessment	9/1/05	8/24/07
Task 4	Land ownership analysis	9/1/05	2/24/06
Task 5	Tribal load assessment and export markets	9/1/05	2/8/06
Task 6	Transmission and inter-connection considerations	10/3/05	4/23/07
Task 7	Technology analysis	3/1/06	6/30/06
Task 8	Economic analysis	1/30/06	8/17/07
Task 9	Environmental assessment	2/1/06	7/31/07
Task 10	Benefit assessment	2/1/06	6/29/07
Task 11	Preliminary system design	12/5/05	6/1/07
Task 12	Training and other tribal professional development	1/23/06	7/31/07
Task 13	Long-term operating and maintenance planning	2/26/07	5/31/07
Task 14	Project planning for implementing a sustainable	3/1/06	6/15/07
Task 15	Investigate financing options	5/2/06	6/15/07
Task 16	Plan for a Tribal Council Resolution	11/1/05	6/29/07
Task 17	Write comprehensive business plan	1/30/06	8/20/07

OBJECTIVES



- To make electricity available to all the homes within the Nation, wind energy development will play a key role in this objective; and,
- To open the range of economic development activities that provide long, challenging and prosperous careers for young Navajos.
- To utilizing existing Tribal organization, Enterprise and Manpower on the Navajo Nation to develop this feasibility study.



Project Narrative





NTUA in partnership with NAU will determine most feasible sites on the Navajo reservation.

NTUA will assign staffs to survey and map out the most feasible area and route to extend transmission line to a sub-station.

NTUA and NAU will monitor the sites for twelve months period and develop a comprehensive site studies of the sites.

A meteorologist will be consulted to assist the team in choosing proper site, review and analysis data.

Project Coordination and Leadership





- Request for a Building Permit to install 2nd Met tower at Aubrey Cliffs to Coconino County Planning and Zoning Dept.
- Arizona Game & Fish Department and NAU's Environmental Monitoring and Assessment (EMA) have agreed to develop avian studies protocol.
- Arizona Game & Fish Department and NAU
 have agreed to perform a study to
 determine the effects of meteorological
 towers on avian mortality
- NAU has secured an exemption from the Arizona Registrar of Contractors that required a licensed contractor to install meteorological towers in Coconino County.





Hardware Purchase

NTUA selected and purchase wind assessment equipments from NRG.

Assisted NAU in evaluating Wind resource assessment software (WindPRO 2.5)

Site Specific Renewable Resource Assessment

Wind data are currently collected and analyzed at two sites: Grey Mountain and Aubrey Cliffs with Northern Arizona University (NAU) NTUA has collected data at 4 other wind sites

Navajo Niyol (Wind) Team





NTUA selected a Navajo Wind Project Team, which will consist of representatives from various organization to assist in the wind energy assessment, and develop a technical feasibility study of the wind energy resources on the Navajo Nation.

- NTUA selected 10 individual from various organization.
- NWT met every quarterly and annually to review the progress of the Project.
- 2005 Wind (Niyol) Scheduled a Kickoff meeting held in Window Rock, Arizona

Navajo Wind Project- Project Team

Organization

Dine' Care

Navajo Busi<u>nesses</u> Crownpoint Technology Institute

National Renewable Energy Lab.

Sandia National Lab.



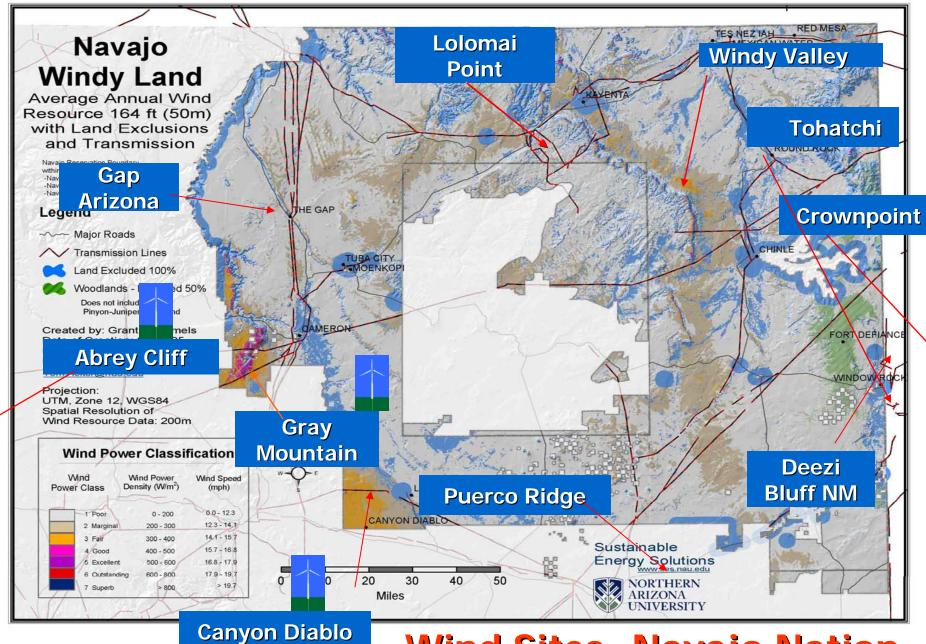
Northern Arizona University

Dine Power Authority

Navajo Tribal
Utility Authority

Navajo Nation Government

ICOUP



Wind Sites Navajo Nation





PROGRAM OVERVIEW



NTUA plans consist of the following,

- Expedite the development of wind energy sites
- Implementation of sites plan
- Engineering detail design of a wind farm for the Nation









Navajo Tribal Utility Authority Navajo Nation Council directed to all Tribal Programs and Enterprise to develop ,research ,and seek new plans to generate outside revenue for the Nation

Navajo
Engineering
Construction
Authority

Dine Power Authority Navajo Nation Government

Navajo Tribal Utility Authority









NN Council approved a resolution for NTUA to build electric generating facilities to services its load and not depend on off –reservation electric generating facilities











4.

NTUA is proposing to conduct a 24 months comprehensive wind energy resources evaluation an development of a wind farm feasibility study











The Navajo Nation and NTUA has the experience in carrying out this feasibility project.

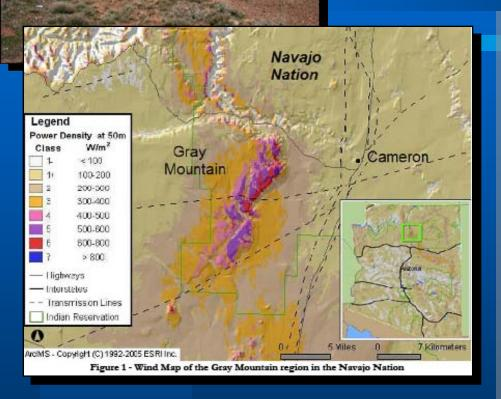








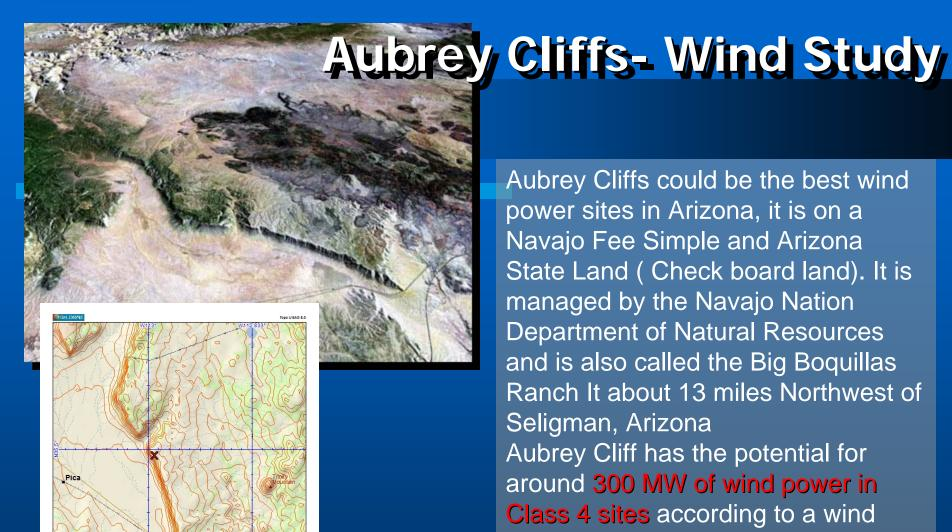
Grey Mountain -Wind Study



Grey Mountain, one of the best wind power sites in Arizona, is within the Southeast corner of the Navajo Nation, about 50 miles North of Flagstaff, AZ.

In addition to a large area of Class 3 sites, Gray Mountain has the potential for around 430 MW of wind power in Class 4 sites and 210 MW in Class 5 sites, according to a wind map generated by TrueWind Solutions

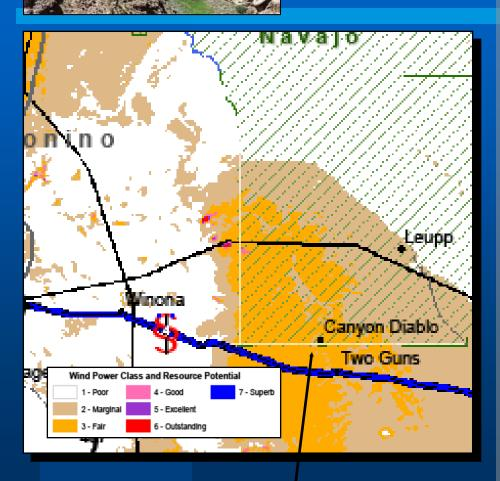
Gray Mountain is very close to multiple major transmission lines and a large substation, called the Moecopi Substation.



Aubrey Cliffs could be the best wind power sites in Arizona, it is on a Navajo Fee Simple and Arizona State Land (Check board land). It is managed by the Navajo Nation Department of Natural Resources and is also called the Big Boquillas Ranch It about 13 miles Northwest of Seligman, Arizona Aubrey Cliff has the potential for around 300 MW of wind power in Class 4 sites according to a wind map generated by TrueWind Solutions Aubrey Cliffs is very close to major 230 KV transmission lines (6 miles

est.)

Canyon Diablo - Wind Study

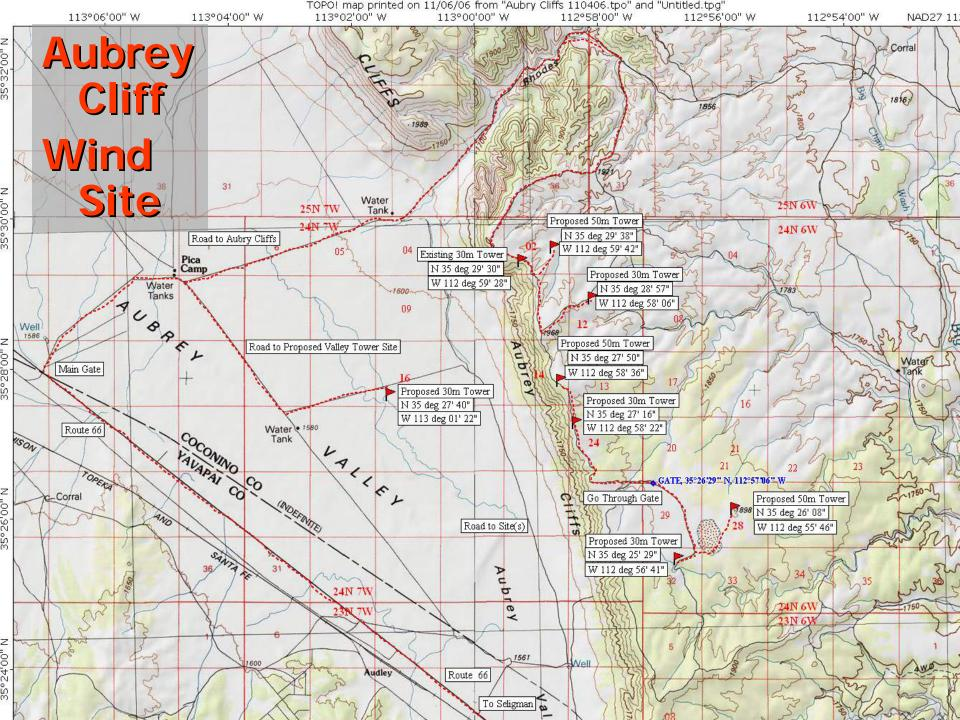


Canyon Diablo wind site has a moderate wind power sites in Northern Arizona, it is on Navajo Trust Land between the Navajo community chapter of Luepp and the ghost town of Two Guns, Arizona. Canyon Diablo has the potential for less than 200 MW of wind power in Class 3 sites according to a wind map generated by TrueWind Solutions

Canyon Diablo is very close to major 115 KV transmission lines (8 miles est.) to the north near the Luepp natural gas compressor station.

Further study will be required at this proposed site- No Met Tower was installed- The proposed Sunshine Wind Farm was sited on the south end of this Wind Project.

Sunshine Wind Farm



Aubrey Cliff- Wind Sites





First Wind Site- Met Tower permit was approved by State Land Office- All required approval were completed


Five new wind site- All sites were approved by the Coconino Planning Commission

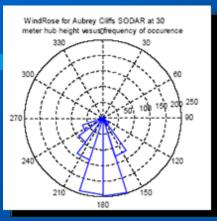
Northern Arizona University will conduct land clearance to these sites.

Navajo Nation- Resources Committee will make the final determination of which developer they will work with.

Big Boguillas ranch is owned by the Navajo Nation- Land is a Fee Land /State Land-checker board

Aubrey Cliff Wind Site -Sodar Analysis





Surface wind flow test around the Aubrey Cliff area where NTUA wind anemometer and SODAR assessment are currently being tested by Northern

Arizona University









NTUA Met tower Installation /Aubrey Cliffs





Gray Mountain Windy Land

Average Annual Wind Resource 230 ft (70m) with Land Exclusions and Transmission

Navajo Reservation Boundary

- within Arizona includes: -Navajo National Monuments
- -Navajo Trust Land -Navajo-Hopi Joint Use Areas

Legend

~~ Major Roads



Transmission Lines



Land Excluded 100%



Woodlands - Excluded 50% Does not include Pinyon-Juniper Woodland

Created by: Grant Brummels Date of Creation: 9/7/2005 For more information contact: Dr. Tom Acker

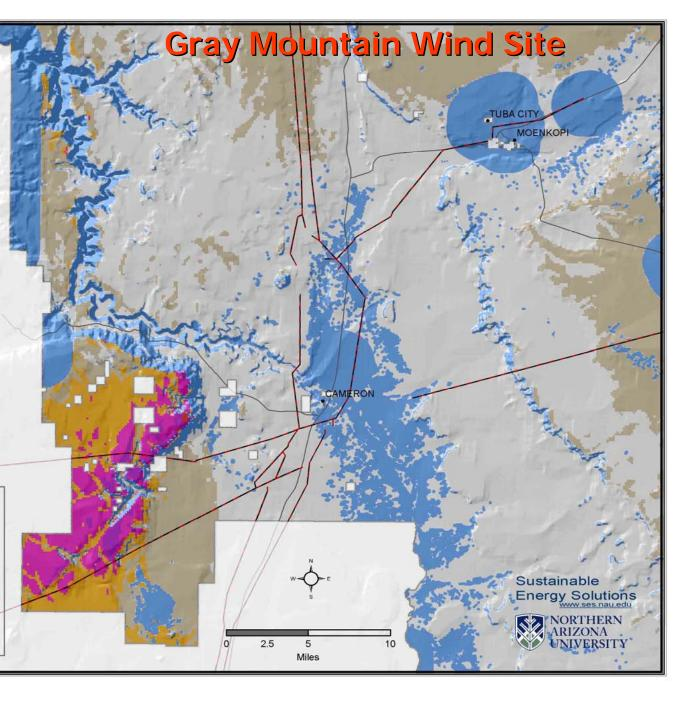
Tom.Acker@nau.edu

Projection:

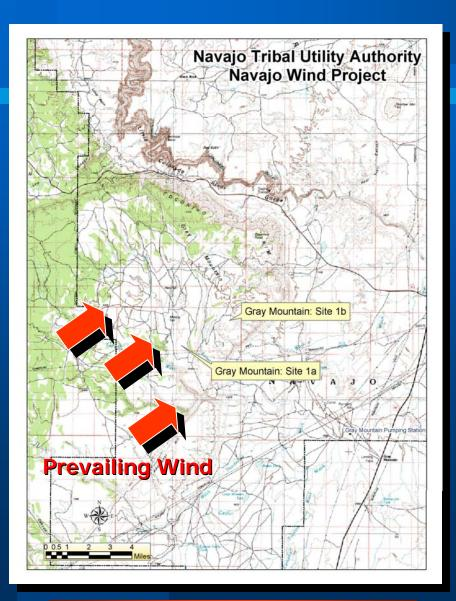
UTM, Zone 12, WGS84 Spatial Resolution of Wind Resource Data: 200m

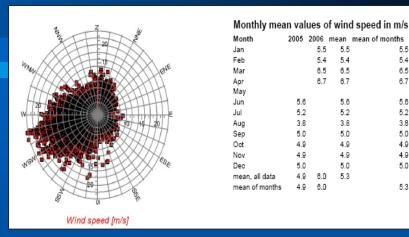
Wind Power Classification

4000	Mind er Class	Wind Power Density (W/m²)	Wind Speed (mph)
	1 Poor	0 - 200	0.0 - 12.3
	2 Marginal	200 - 300	12.3 - 14.1
	3 Fair	300 - 400	14.1 - 15.7
	4 Good	400 - 500	15.7 - 16.8
	5 Excellent	500 - 600	16.8 - 17.9
	6 Outstandin	ng 600 - 800	17.9 - 19.7
	7 Superb	> 800	> 19.7

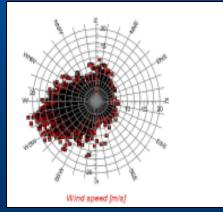


GRAY MOUNTAIN WIND SITE





50 meter



Monthly mea	ın va	U06 (OF WITH	a epeea in i	mve
Month	2005	2006	mean	mean of mont	he
Jen		4.7	4.7		4.7
Feb		4.7	4.7		4.7
Mor		5.5	5.5		5.5
Apr		5.8	5.8		5.8
May					
May Jun	4.9		4.9		4.9
Jul	4.6		4.6		4.6
Aug	3.3		3.3		3.3 4.2 4.0
Aug Sep	4.2		4.2		4.2
Oct	4.2 4.0		4.0		4.0
Nov	4.2		42 43		4.2
Dec	4.3		4.3		43
meen, all deta	4.2	5.2	4.5		
mean of months	4.2	5.2			4.6

4.9

20 meter

Gray Mountain Wind Sites





- Second Wind Site- Met Tower permit installed.
- Second Wind Site- All clearance were completed. Grazing permit tee signed consent forms.
- Avian and Bat Study ongoing with Northern Arizona University
- International Piping Products negotiated with Cameron Chapter to conduct feasibility study .?
- Cameron Chapter supported thru a chapter resolution for IPP to study and develop the Wind Farm at Grey Mountain.?
- Cameron Chapter supporting resolution was approved-Met Tower Installed-Collecting Wind Data-NTUA

Gray Mountain Wind Site – Second Tower





Engineering Survey

Legal survey by a license surveyor was completed

- Site review for Met Towers completed
- Legal description of the area
- Approval was given to IPP under a conditional Use Permit by Navajo Business Regulatory Office

Environmental Assessment

Survey for cultural inventory was completed for permit

- Biologist surveyed completed for Biological assessment for revocable permit.
- Site specific protocol and survey design for avian and bat species at Grey Mountain wind sites is on going.

NTUA Met Tower Installation – Grey Mountain







NTUA Met Tower Installation – Grey Mountain







Navajo Nation Wind Development Process

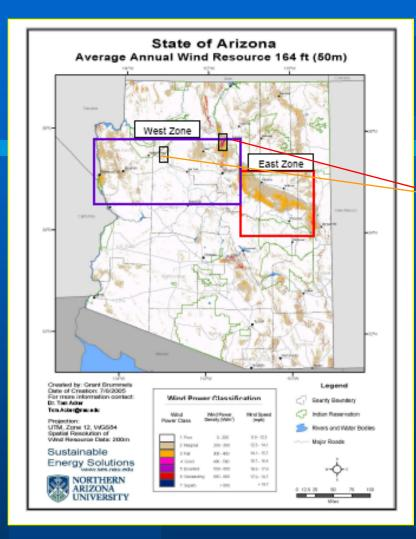




- Site Selection
- Land Agreements
- Wind Assessment
- **Environmental review**
- Economic Modeling
- Interconnection Studies
- Permitting
- Sales Agreements
- Financing
- Turbine Procurement
- Construction contracts
- Operation and Maintenance

Navajo Tribal Utility Authority







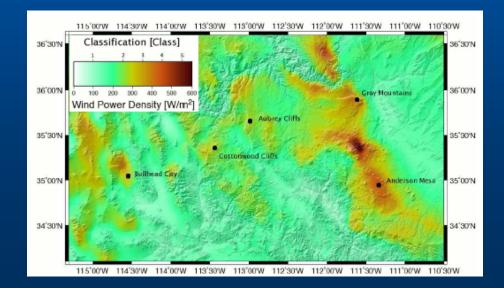






Arizona Public Service Wind Integration Cost Impact Study

		MW of Installed Capacity				
	Wind Energy:			4%	4%	10%
Modeling Zone	Site \ Diversty:	Diversty: Med High Med L		Low	Med	
West / APA	Bullhead City		78			
	Cottonwood Cliffs		36			
	Aubrey Cliffs	36	72	144		324
7	Gray Mountain	72	36	180	288	324
	Anderson		72	144	180	324
East / APSCo	Young		36			288
	Pinedale		36			
	Hay Hollow		36			
	Greer		72			
	Springerville		36			
	Total	108	510	468	468	1260

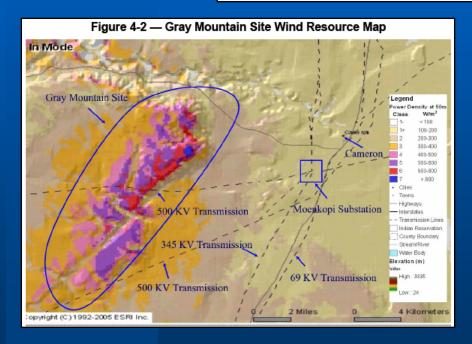


Study of Potential Mohave Alternative/Complementary Generation Resources

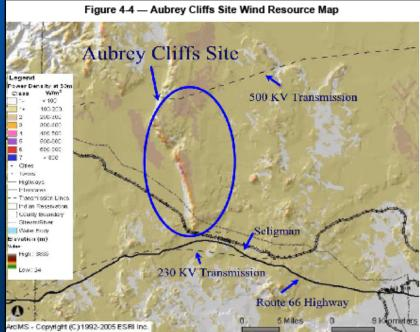




Site	Gray Mountain	Aubrey Cliffs	Clear Creek	Sunshine
Wind Class at 80 m	4 to 7	4 to 5	3+ to 4	3
MW	450	100	75	60



Report Prepared for Southern California Edison



Study of Potential Mohave Alternative/Complementary





Generation Resources

4.1.5.1 Gray Mountain

The Gray Mountain site has between 23,000 and 34,000 acres (35.9 to 53.1 sq. mi.) on which to site wind turbines. Assuming an average of eight turbines per section of land, the number of turbines that could be sited (assuming 1.65 MW turbines) would be 287 turbines, with the potential to site as many as 425 wind turbines. Building 450 MW at this site would equate to 272 turbines using 1.65 MW turbines. If larger turbines are used, somewhat fewer turbines can provide the same number of megawatts.

All of the land at the Gray Mountain site is on the Navajo Reservation and in the jurisdiction of the Cameron Chapter. The elevation at this site is about 6,400 feet above sea level and overlooks the Moenkopi Substation about 10 miles away.

4.1.5.2 Aubrey Cliffs

The Aubrey Cliffs site is an elevated ridgeline or cliff running about 10 miles in length and overlooking Aubrey Valley. This site is very similar in its appearance to many sites developed around McCamey, Texas, along high mesas and ridgelines. The elevation at this site is about 6,300 feet above sea level. If the site is limited to one or two rows of turbines sited along the length of the ridge, this site would consist of about 5,200 acres (8.1 sq. mi.). Assuming a spacing of 750 feet between turbines, about 56 turbines and 92 MW can be sited per row along the ridgeline. It is important to note that the land ownership at this site is a checkerboard of State Trust land and Navajo fee land. Therefore, both the Arizona State Land Department and the Navajo Nation would need to participate to allow this project to proceed as envisioned.

Report Prepared for Southern California Edison

PLANS for 2007

TASKS

Tribal Load Assessment- Export Market

- Transmission –Interconnection Study
- Technology Analysis
- Economic benefits analysis for the Navajo Nation
- Site Assessment, Protocols, and Surveys for Avian and Bat Species at Wind Research and development a Grey Mountain and Aubrey Cliff
- Preliminary system design
- Long term O&M planning
- Investigate Financing Options- Navajo Nation
- Resolution to Navajo Nation Council and Oversight Committee
- Comprehensive business plan



Key Issues



- 1. Land clearance-
- 2. Tribal- Federal (BIA) Bureaucracy
- 3. Legal Issues
- 4. Approval from grazing permit tee
- 5. Chapter approval
- 6. Tribal approval- SAS process Resource Committee
- 7. Tax issues
- 8. Environmental Group
- 9. Avian and Bat Issues
- 10. Fees
- 11. Rights of Ways
- 12. Appraisal of Land
- 13. Restitution-compensations
- 14. County Zoning Issues
- 15. Private Developers-Consultants

