DOE TEP 2004



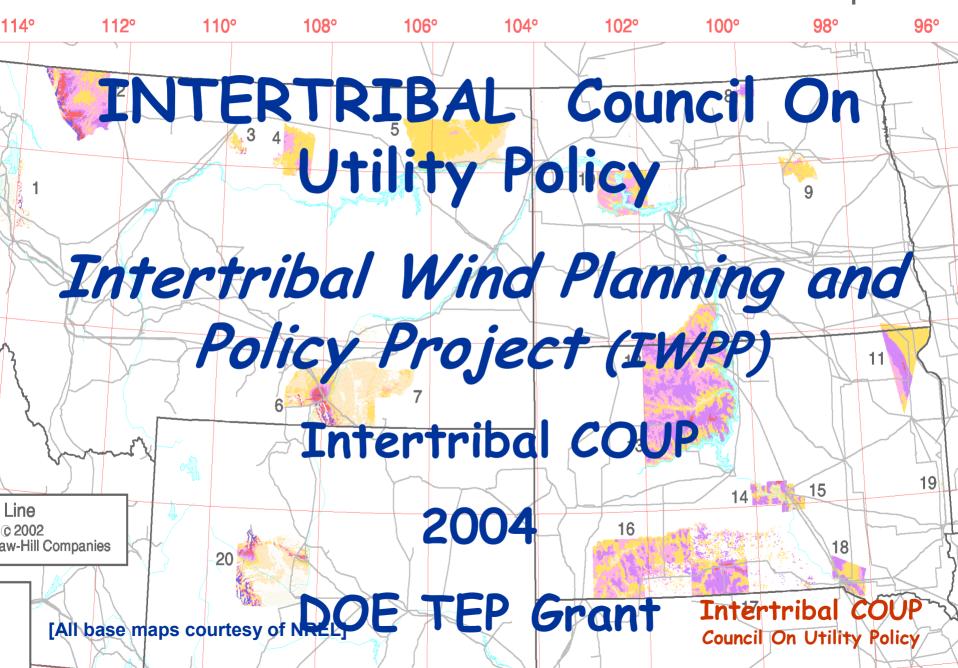
Tribes Building Sustainable Homeland Economies

P.O. Box 25, Rosebud, SD 57570

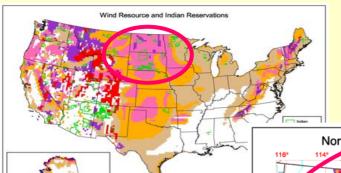
Pat Spears, President - Lower Brule Reservation, SD
Terry Fredericks, Vice President - Ft. Berthold Reservation, ND
Bob Gough, Secretary - Rosebud Reservation, SD
Sam Allen, Treasurer - Flandreau Santee Reservation, SD
Rpwgough@aol.com

www.EnergyIndependenceDay.org

Northern Great Plains - Indian Reservation Wind Resource Map

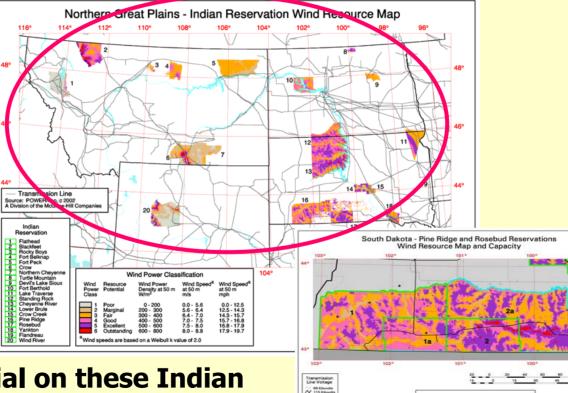


The TREMENDOUS WIND POWER RESOURCES



Found on the NORTHERN GREAT PLAINS INDIAN RESERVATIONS:

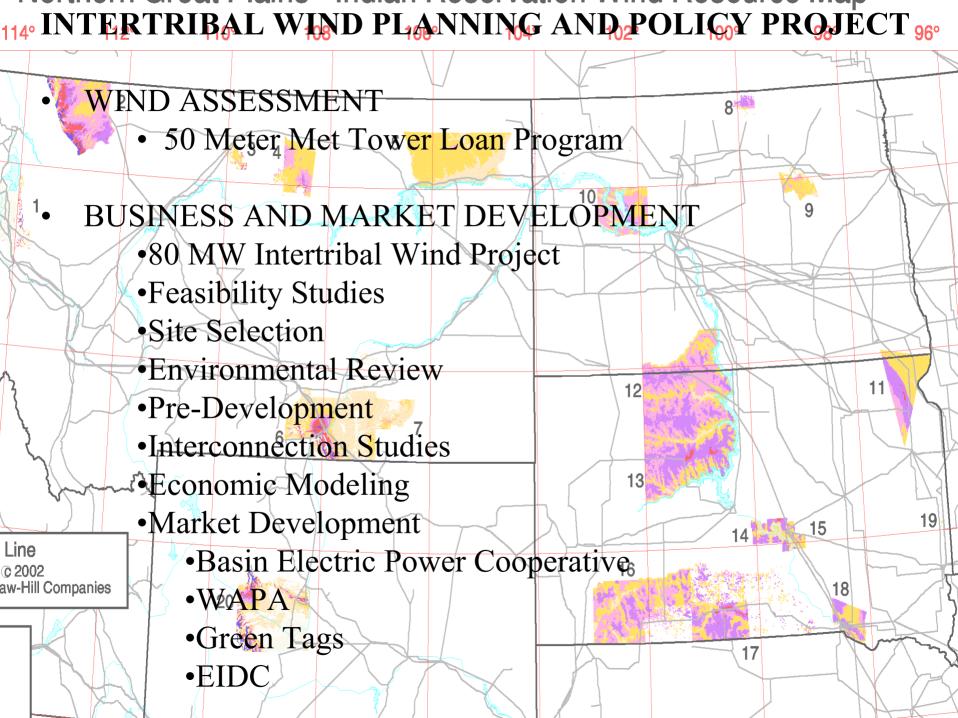
Twenty Northern
Plains Indian
Reservations hold
several hundred
gigawatts of wind
power potential.

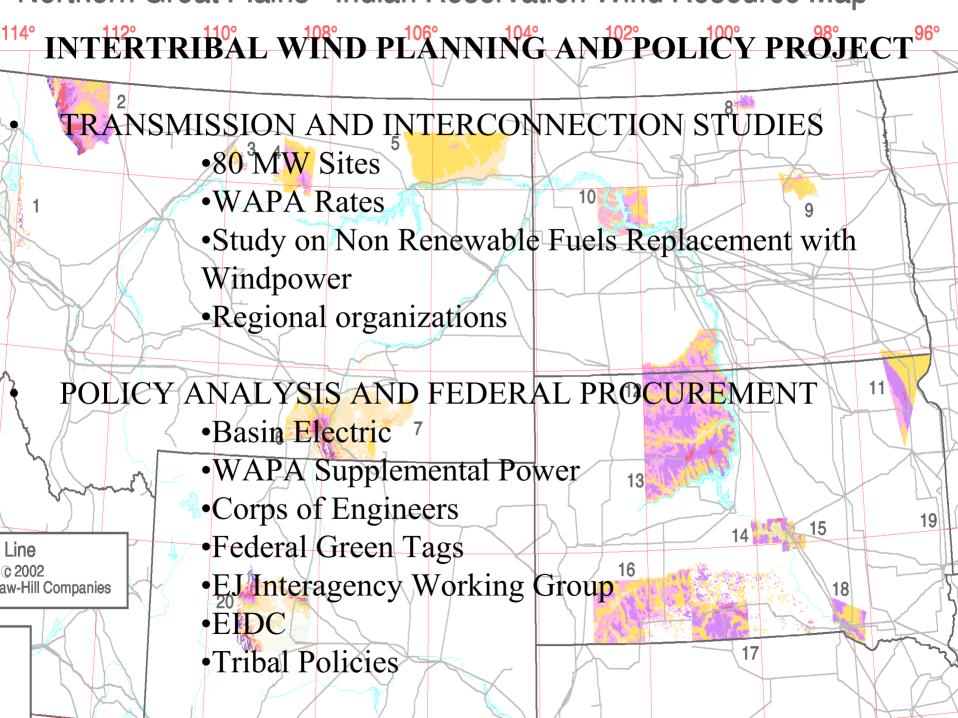


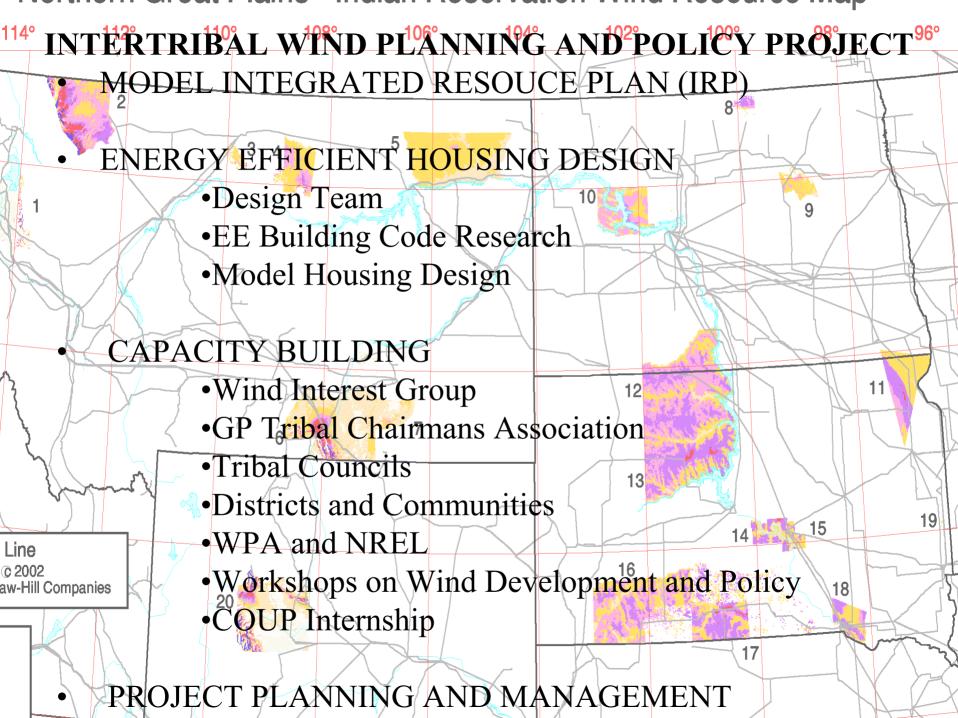
Wind power potential on these Indian Reservations alone is more than enough to meet North American Kyoto targets.

www.EnergyIndependenceDay.org

Intertribal COUP

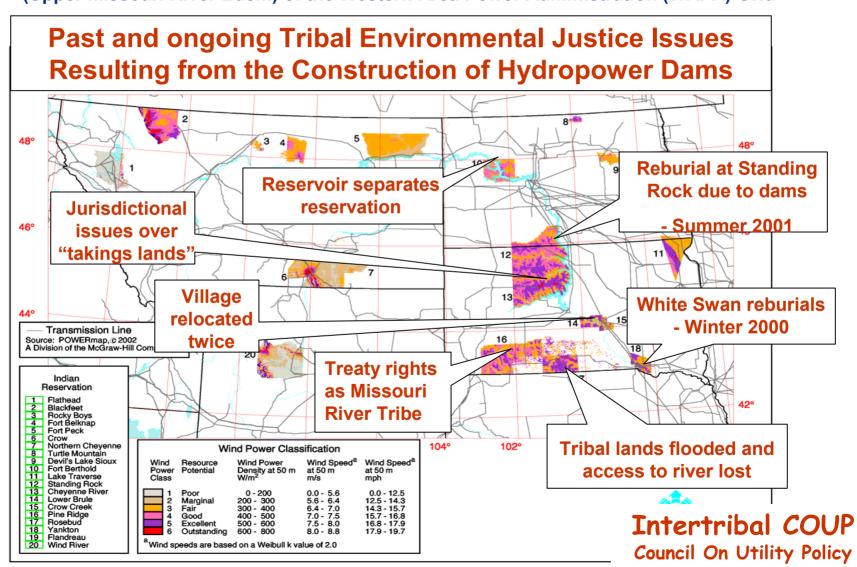






Intertribal Wind Planning and Policy Project Intertribal Council On Utility Policy (COUP)

Wind Resources on Northern Plains Reservations located in the Eastern Pick-Sloan Region (Upper Missouri River Basin) of the Western Area Power Administration (WAPA) Grid



Rosebud Sioux & Intertribal COUP Environmental Justice Revitalization Plan:

3,000 MWs of Tribally Owned Wind Power Across the Northern Great Plains Financed Through Sales of Energy and Environmental Attributes ("Green Tags")

Rosebud/COUP EJ Revitalization Tribal Wind Power Plan

Phase 1 (Up and Running):

750 kW Turbine on Rosebud Indian Reservation
1st Tribally owned, large scale utility turbine
Commissioned March 4th, Dedicated May 1st, 2003
Phase 2 (2004/5):

30 to 50 MW Wind Ranch on Rosebud Reservation Phase 3 (2004/5):

80MWs: 10 MW Wind Ranches on 8 Reservations

Phase 4 (2004-2007):

Replicate across the Northern Great Plains

Phase 5 (2010):

3,000 Tribal MW on Great Plains Reservations

For additional details, please contact:
Patrick Spears, Intertribal COUP
605-945-1908 or Pnspears2@aol.com
or
Phil Two Eagle, Director

RST Resources Development 605-856-5644 or PD2Eagle@gwtc.net

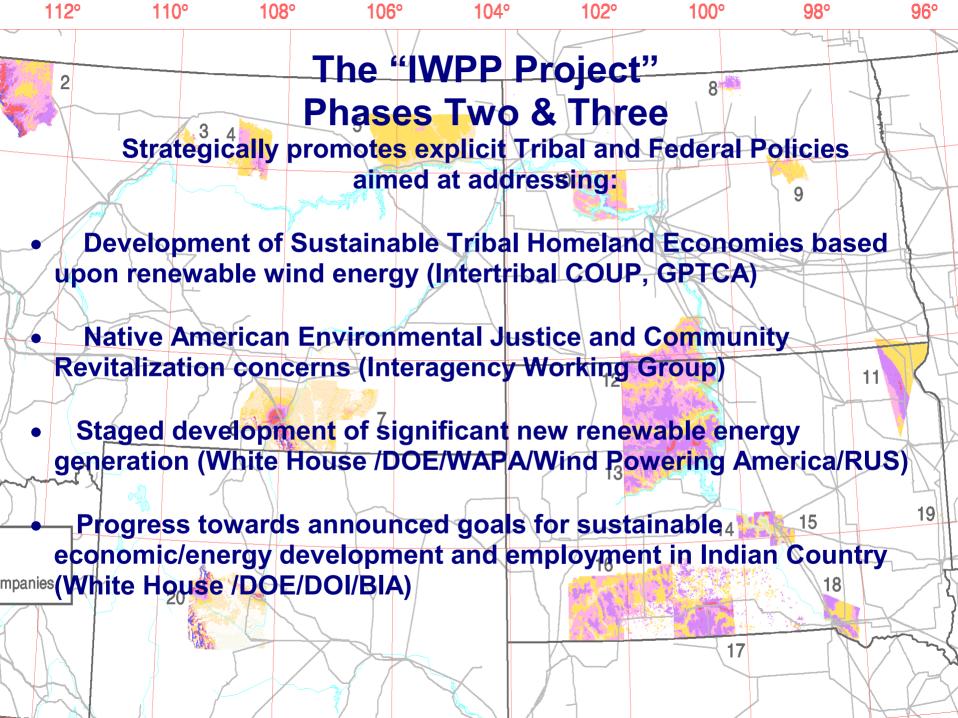
Tribal Wind Power for Sustainable Homeland Economic Development

www.EnergyIndependenceDay.org

Intertribal Council On Utility Policy

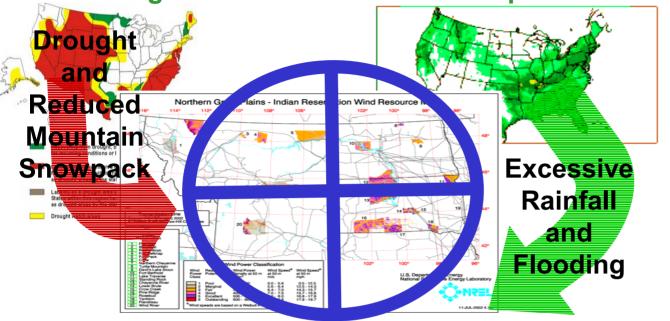






TRIBAL WIND - FEDERAL HYDROPOWER:

Breaking the Positive Feedback Loop in the CO2 Energy Cycle



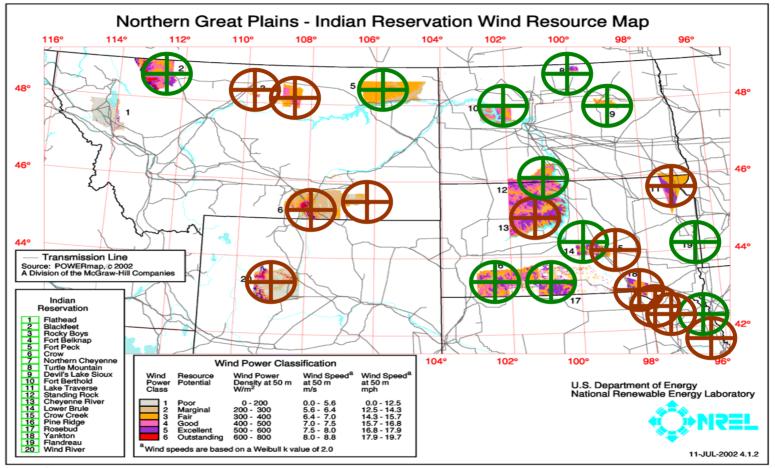
Tribal Wind can replace diminishing Federal Hydropower on Federal Transmission Grid.

Council On Utility Policy

- ... Present drought and precipitation shifts that are consistent with changing climate scenarios associated with increased levels of CO2 from coal fired power plants-- the "New Normal"!
- Missouri River dam operations are managed by the Corps of Engineers based upon the last 100 years of flow -- Hydropower production for WAPA based on the "Old Normal".
- Hydropower is only an incidental responsibility of the Corps of Engineers which holds back water due to drought and flood conditions, resulting in less hydropower production.
- Hydropower marketing administration (WAPA) buys lignite coal power to offset hydropower shortfalls, which only increases the atmospheric CO2 intensity, resulting in greater drought and precipitation shifts, leading to ...
 Intertribal COUP

Northern Plains Reservations in WAPA-PS Service Territory:

Eleven of 23 Reservations with anemometer wind data in 2002





Reservations with available wind data: 4 in North and 4 in South Dakota, 2 in Montana, and 1 in Nebraska.



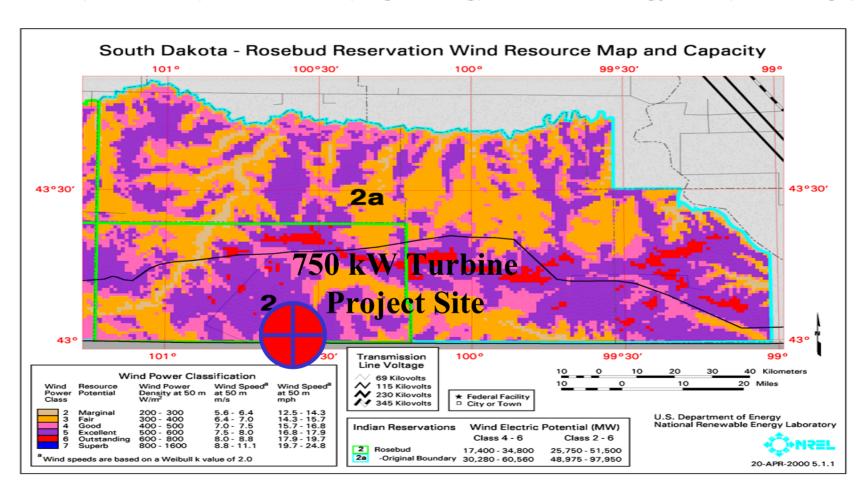
Reservations with no wind data available: 4 in Montana, 4 in South Dakota, 3 in Nebraska and 1 in Wyoming.

Intertribal COUP

Council On Utility Policy

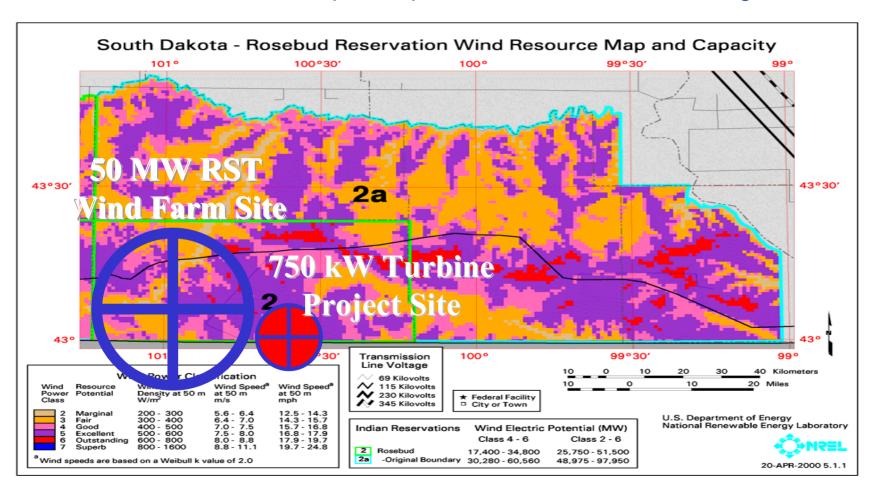
PHASE ONE: 750 kW Wind Turbine - Rosebud - 2003

First 750 kW utility scale wind turbine to be owned and operated by the Rosebud Sioux Tribe through a Tribal partnership with Department of Energy (DOE), the Rural Utilities Service (RUS/USDA), DisGen, Inc. (Engineering) and Native*Energy*, Inc. (Green Tags)



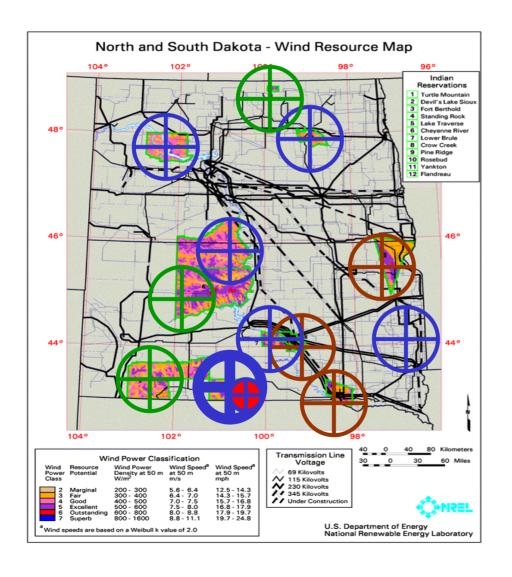
PHASE TWO A: 30-50 MW Wind Ranch - Rosebud - 2004

First Tribal Utility Scale 50 MW Wind Ranch to be owned and operated by Rosebud Sioux Tribe through a Tribal partnership with Department of Energy, Rural Utilities Service w/ other federal / private partners for Green Power & Tag sales.





PHASE TWO B: Distributed Intertribal Wind Ranch - 2004-5 All COUP Reservations Will Have Commercial Anemometer Wind Data



GOAL 2005:

- 50 meter tower anemometer wind data for <u>ALL</u> COUP Tribes
- Intertribal Wind
 Development Plan among
 Interested COUP Tribes

Intertribal COUP Tribes in North and South Dakota:





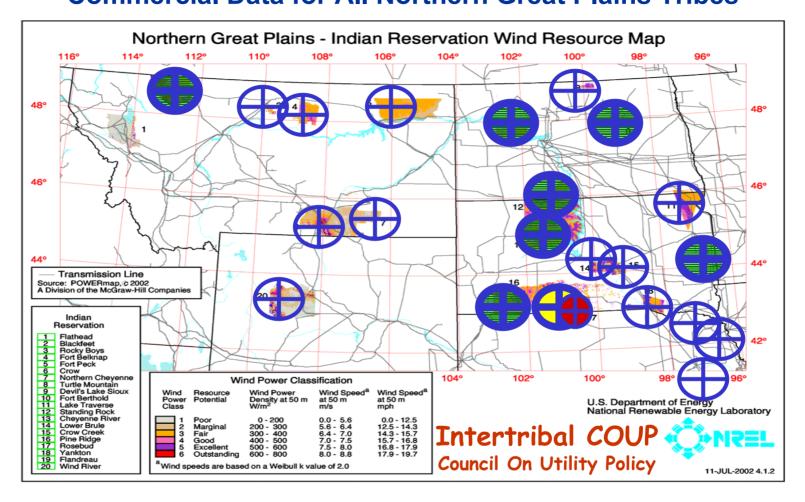






Intertribal COUP
Council On Utility Policy

PHASE TWO C: Commercial Wind Data by 2004 Commercial Data for All Northern Great Plains Tribes



By end of the 2004 Wind Season

Tribes with commercial wind anemometer data:

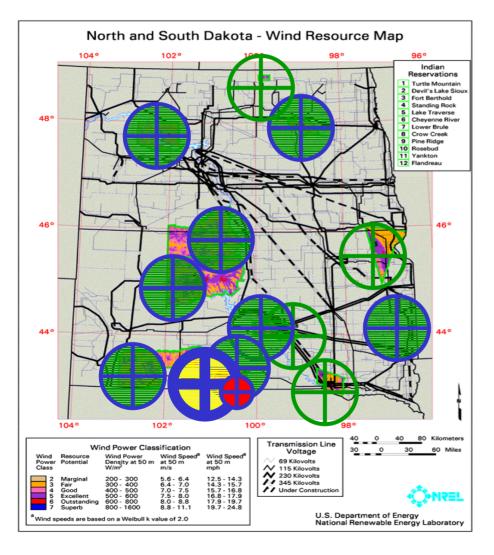
Tribes with operational 100 to 750 kWs wind turbines:

Tribes with commercial wind clusters/ ranches: 10 MW



PHASE THREE: Distributed 80 MW Intertribal Wind Ranch

10 MW Clusters Distributed Across 8 COUP Reservations - 2004-5



GOAL 2004-5: 130.75 MW of COUP Tribal Wind Developed in the Dakotas

First Intertribal Wind Ranch to be owned and operated by the COUP Tribes through federal and private collaboration and partnerships for Green Power and Green Tag sales. Intertribal COUP will encourage and support data collection for all Tribes.

Intertribal COUP Tribes in North and South Dakota:



With wind data



.75 MW



10 MW Cluster

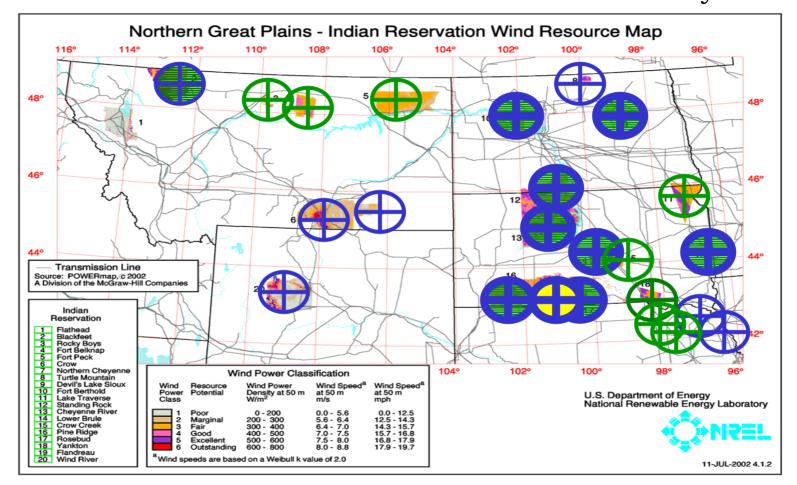


50 MW Ranch

Intertribal COUP
Council On Utility Policy

PHASE THREE: Northern Plains Reservations:

All COUP Tribes have at least 10 MW wind clusters by 2005



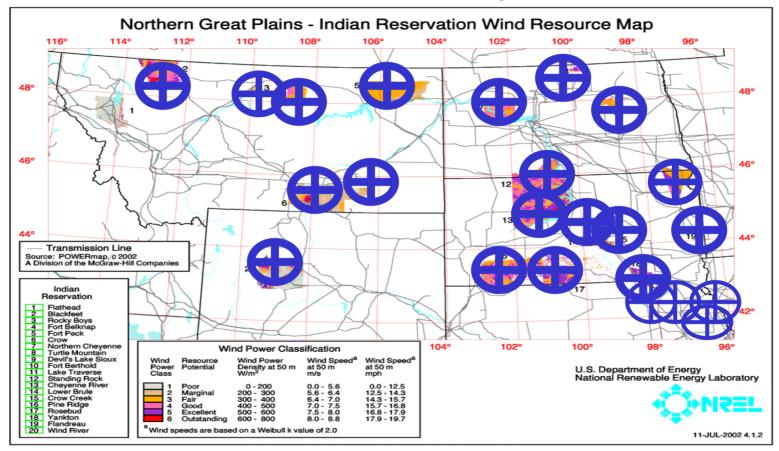
COUP Tribes and/or Affiliates with DOE wind projects





PHASE FIVE: Northern Plains Reservations

All Interested Great Plains Indian Reservations Have Commercial Wind Ranches by 2007-10

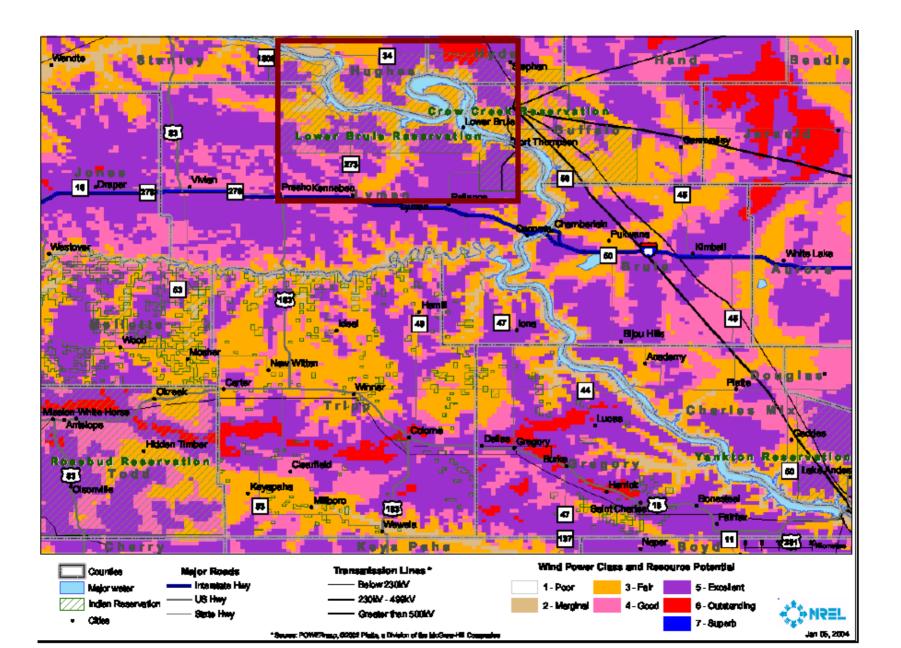


Intertribal COUP Proposal to Western Area Power Administration:

Distributed Wind Facilities of up to 150 MWs on each Reservation Total Tribal Wind Generation of up to 3,000 MWs

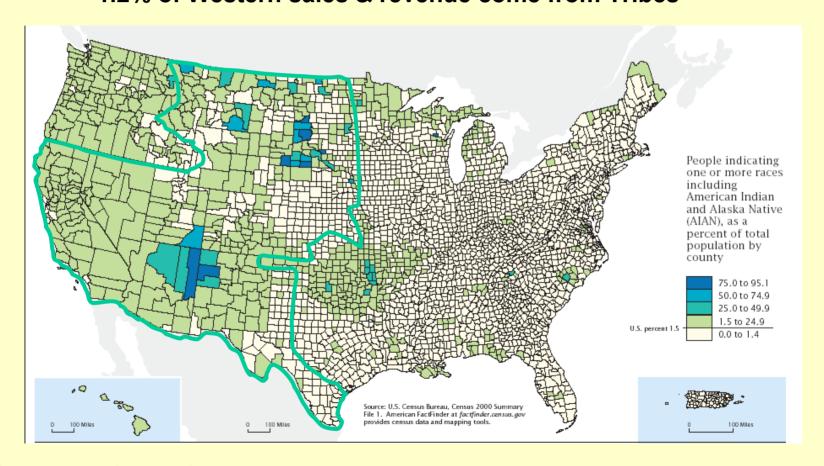


Lower Brule Sioux Reservation



A Few Statistics

43% of all Native Americans in the lower 48 are in Western's service area
29 counties where Tribal population > 25%
17 counties where Tribal population > 50%
300+ Tribes in Western's service area
1.96% of the population in Western's service area are Indian
1.2% of Western sales & revenue come from Tribes

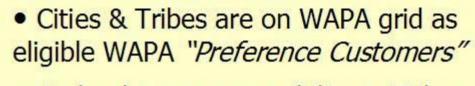


Powering America

WWW.ENERGYINDEPENDENCEDAY.ORG




... And Tribal Renewable Energy



- Federal trust responsibility to Tribes
- Sustainable Homeland Economies
- Great Wind/Hydro Dynamo Potential
- Diminishing Hydropower Resource
- Once 100% renewable, now only 20% hydropower and 80% coal
- Restore Federal Renewable Energy Grid 30% wind /20% hydro / 50% coal-gas





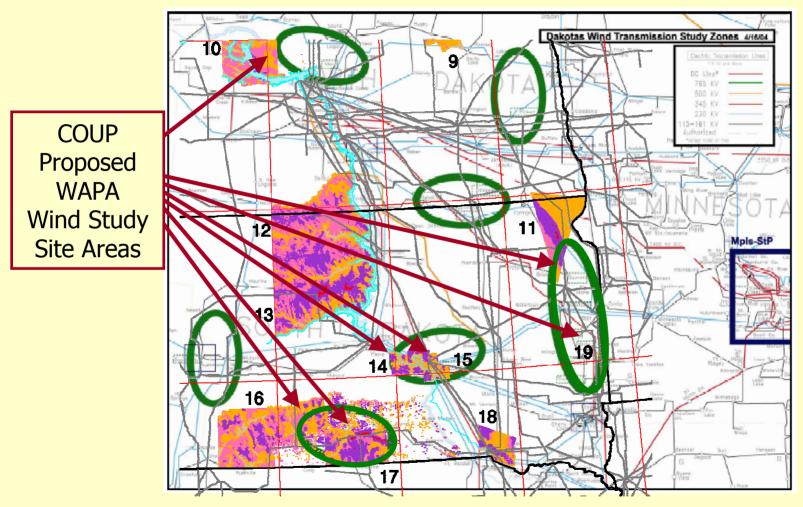


www.EnergyIndependenceDay.org



WAPA / WIND INTEGRATION STUDY AREA

Includes Several Reservation Interconnection Sites

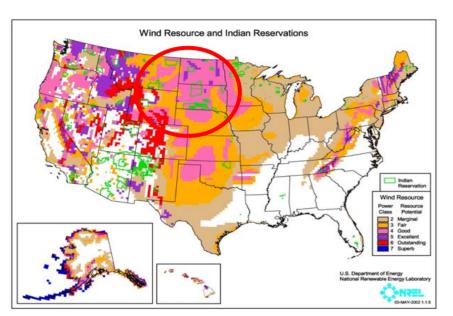


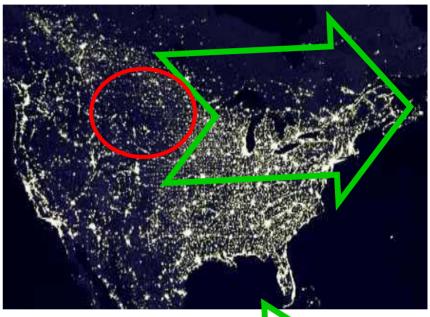
http://www.wapa.gov/ugp/study/DakotasWind/Zone%20Map.pdf



Learning That We Live in A WINDSHED!

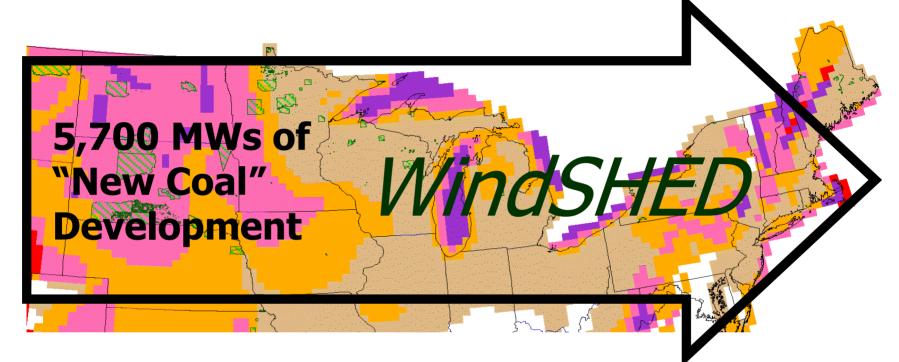
The Richest Renewable Energy Regime in the World is Just Upwind from the Region of Greatest Energy Consumption and Acid Rain Impacts in North America!!





Sustainable Homeland Economic Development based on Tribal Wind Energy Generation Downwind communities support and benefit from Tribal Wind Energy

A CHOICE: In this decade, the Northeastern U.S. can have the downwind fossil fuel emissions of at least ...



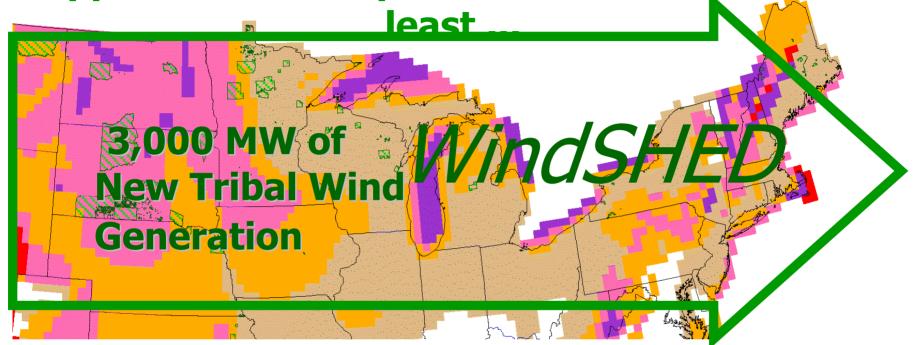
There are 5,700 MW of new coal generation projected for the "high boundary" case announced in the four northern Great Plains (MT, WY, ND & SD) states through 2007, complete with:

- 31,986,746 tonnes of CO2 (contributing to global warming)
- 28,962 tonnes of SO2 and 22,770 tons of NOx, (acid rain downwind), and
- **691 kilograms of mercury** (air borne toxin to downwind waters & wildlife) **estimated to be annually associated this new fossil fuel development.**

www.EnergyIndependenceDay.org


Intertribal COUP

With "Tribal Green Tags" the WindSHED can support the development on Tribal lands of at



- Tribal Green Tags (downwind environmental benefits associated with upwind clean energy development) generated by tribally owned, utility scale wind turbines developed on Northern Great Plains Indian Reservations.
- Tribal Green Tags result direct and practical improvements in the economic and ecological health in our region's WindSHED, for both the host reservations and for all the downwind communities.







Local Governments for Sustainability









Honor the Earth

a voice for the earth...a voice for those not heard

Intertribal COUP

www.EnergyIndependenceDay.org

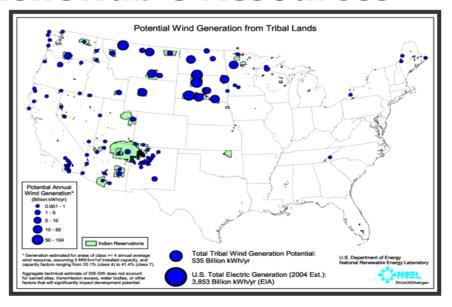
Intertribal COUP Plan For Partnership: 150 US Cities for Climate Protection

(ICLEI ~ International Council for Local Environmental Initiatives)

American Indian Tribes and Nations

Coupling Urban *Kyoto* Commitments with Tremendous Tribal Renewable Resources







American Leadership Energy Independence Day. org

Local Government/Tribal Partnership Signers to Date

Great Plains Tribal Chairman's Association Rosebud Sioux Tribe

Three Affiliated Tribes of the Fort Berthold Indian Reservation Lower Brule Sioux Tribe National Congress of American Indians

Arcata, CA Aspen, CO

Berkeley, CA Boulder, CO

Bridgeport, C

Brooklyn, N' Burlington, VT

Dakota CO, MN

Denver, CO

Duluth, MN

Palm Desert, CA Fairfax, CA

Ronner Park, CA Hilsborough CO

Hollywood, FL

Honolulu, Ht

Madison, WI

Medford, MA

Missoula, MT

Olympia, WA

Minneapolis, MN

New Haven, 67

Salt Lake City, UT

Santa Barbara, CA

Santa Gruz, CA

Somerville, MA

Stamford, CT

Vermont, VT

Williamstown, MAICLEI

Windsor, CA

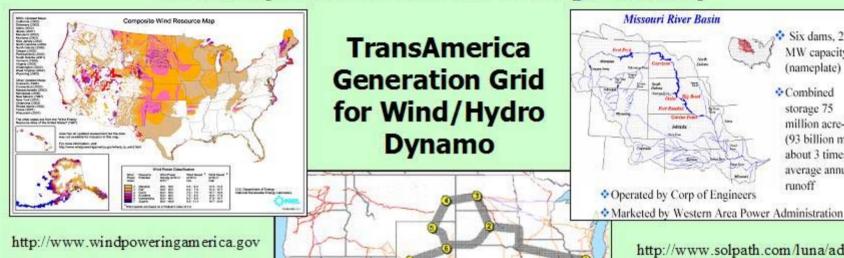
Governments for Sustainability

Intertribal COUP

www.EnergyIndependenceDay.org

Tribal Wind / Federal Hydropower Renewable Energy Dynamo

World's Largest Hydropower Storage System **Could Operate as a Wind Storage Battery**



http://www.solpath.com/luna/admin/ documents/NEITS AWEA present ation 032904.pdf

Six dams, 2500

MW capacity (nameplate)

Combined

storage 75 million acre-feet

(93 billion m3). about 3 times average annual runoff

New and Upgraded Transmission Needed To Deliver Clean Abundant Wind Power to Load Centers

