

NATIONAL ENERGY TECHNOLOGY LABORATORY



Knowledge Management Database (KMD) Demonstration

Rand Batchelder, Chris Wyatt, Dale Cunningham September 15 & 16, 2009



Overview

- The Federal Advisory Committee Recommended That ORD Develop A Knowledge Management Database That Would Be Used As A Repository for Research and Development Results Related to the Section 999 R&D Program Including:
 - Program Status
 - A list of projects goals, objectives, status, accomplishments, reports and key personnel contact information
 - The RPSEA Consortium R&D Program
 - 57 project summaries currently available on the NETL Internet
 - NETL Complimentary R&D Program
 - Drilling under extreme conditions
 - Environmental impacts of oil and natural gas development
 - Enhanced and unconventional oil recovery
 - Resource assessment
 - Ongoing DOE Oil And Gas Programs
 - Other Related Research Products Generated by the Traditional Oil and Gas Research Program At The NETL SCNGO (e.g. Gas Shale Research)

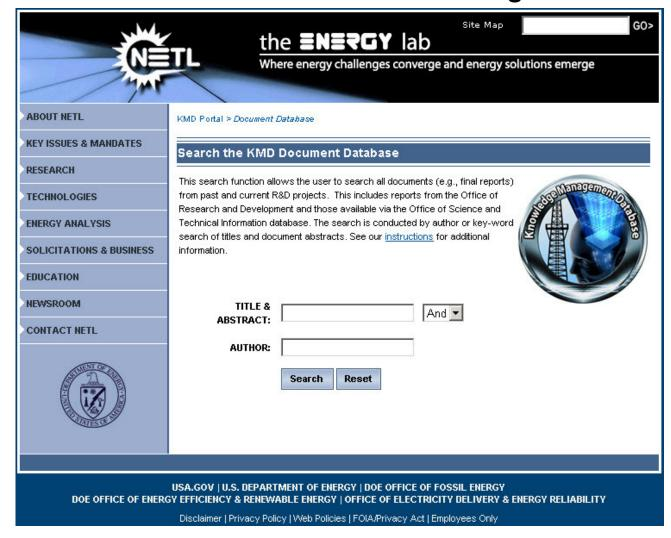
Design

- The KMD includes a simple entry URL: www.netl.doe.gov/KMD
- A branding logo is included to identify key KMD pages
- An entry portal to the site identifies four options for searching documents and data on oil and gas research
 - 1. Document Database
 - Provides SQL database search of content using document title and abstract
 - Includes content from the CD/DVD Database, NETL Web site, NETL ProMIS, NETL Morgantown Library, Tulsa Project Office, and OSTI (will include Laramie Project Office [LPO] content in near future)
 - Currently provides links to more than 9,000 files
 - 2. CD/DVD Database
 - Provides "Google" search of content for indexed files
 - Includes links to all CD/DVDs related to oil and gas research at NETL and content from the NETL site (i.e SCNGO, Section 999, etc.)
 - Currently provides links to more than 5,000 files
 - 3. Section 999 Database Includes links to EPAct 2005 project summaries
 - 4. Section 999 Tech Transfer Index Includes index with links to Technology Transfer products (reports, publications, presentations, etc.)

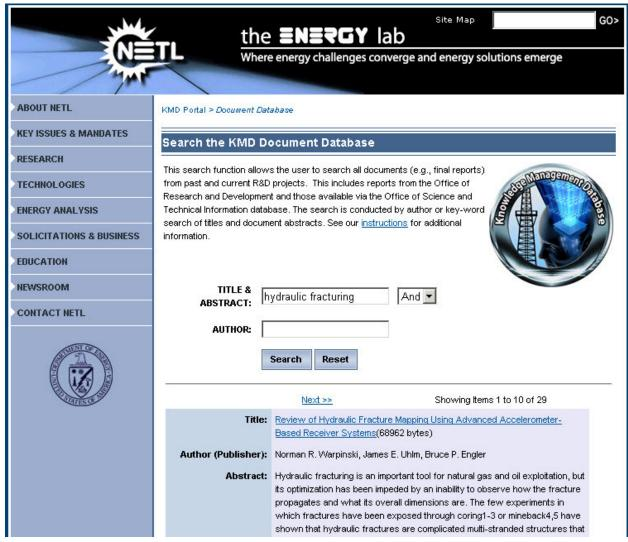
KMD Portal Page



KMD Document DB Search Page



KMD Document DB Search Results




CD/DVD Database Search Page



CD/DVD Database Search Results



Section 999 Database Search Page



Section 999 Database Search Results



Design

- The site will include GIS and Data Visualization (e.g. Xcelsius) in the near future
 - Currently working through NETL IT Security Policy Analysis for deployment
 - Utilize readily available GIS shapefiles from USGS, MMS, EIA, EPCA Phase III study and others
 - Three web map services are complete or will be complete in the near future:
 - 1. Gulf of Mexico Deepwater
 - 2. KMD Oil and Gas Resources of the United States
 - 3. Allegheny National Forest
- Future emphasis will focus on development of value-added products and incorporate commercial data from Ventyx (Velocity Suite), ARI (Big Oil Field Database), Nehring Associates (Significant Oil and Gas Fields of the United States Database), and others
 - Continue to add documents and links to the Document Database (5,000+ additional NETL Library hard-copy reports, ~5,000 LPO microfiche, etc.)
 - Additional Web map services and Xcelsius dashboards
 - Potential incorporation of MS Silverlight

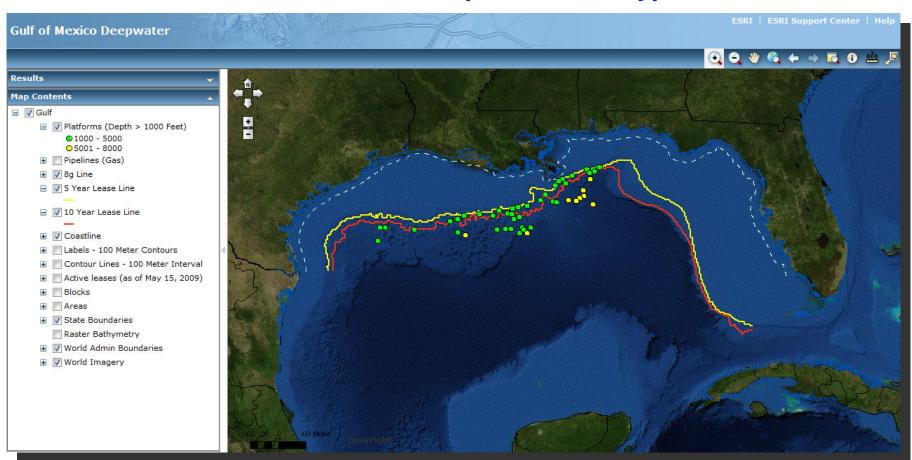
Content Search Tools

- CD/DVD Database online containing previous oil and gas research at NETL
 - Compiles historical research
 - Converts the NETL publications page to a dynamic library for retrieving documents
 - Maintains the CD/DVD tree structure for searching
 - Contains 45 CDs and DVDs with 9,000+ PDFs, 186 Word DOCs, 61 spreadsheets, and 217 databases
- Document Database to allow searching of historical oil and gas research that will contain
 - ProMIS technical/topical reports
 - Key publications from the CD/DVD library
 - Key publications from the OSTI database
 - Key publications from the Tulsa Office (LPO documents in near future)
 - Additional documents from the NETL Morgantown library: 397 final reports in PDF format and references to 5,000+ additional hard-copy reports

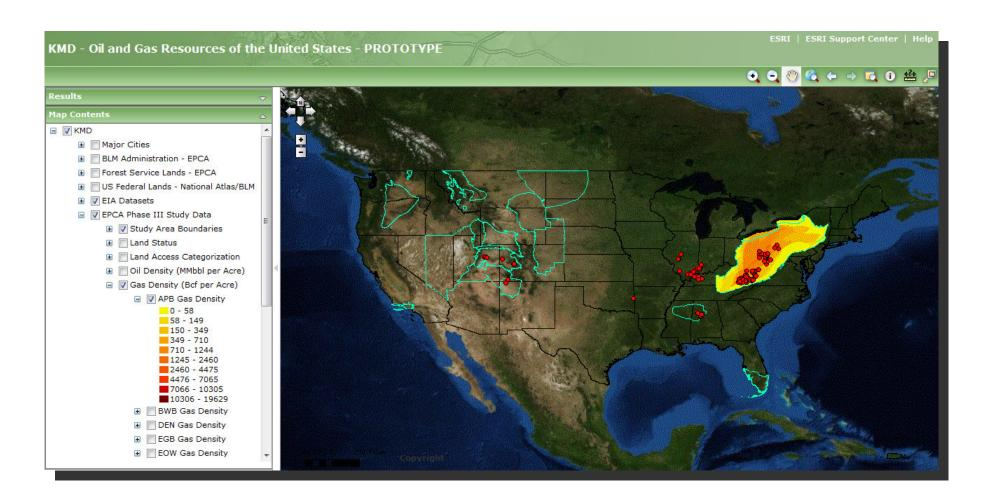
Web Map Services

- ArcGIS Web Map Services to allow visualization of data related to oil and gas research
 - Gulf of Mexico (GOM) Deepwater
 - Data from the Minerals Management Service related to leases (i.e. 5- and 10-year lease lines, active leases, 8g line, coastline, state boundaries, and leases by water depth greater than 1,000 ft)
 - Infrastructure including platforms in water depth greater than 1,000 ft and gas pipelines
 - Location (area and block) and detailed bathymetry data for the GOM
 - Oil and Gas Resources of the United States
 - Data from the Energy Policy and Conservation Act (EPCA) Phase III assessment for onshore oil and gas resources and restrictions/impediments to their development
 - Study area boundaries, land status, and land access categorization
 - Total oil density and total gas density per study area
 - Boundary data including Federal Lands, county/state boundaries, lakes/rivers, highways, railroads, and major cities
 - Data from the Energy Information Administration
 - Boundary data for U.S. oil and gas field maps
 - Coalbed methane cumulative production, reserves and resources, and gassy coal mines
 - Shale gas basins and plays

Gulf of Mexico Deepwater Prototype



Oil and Gas Resources of the United States Prototype



Other Visualizations

- Xcelsius Models to provide a dashboard visualization of detailed oil and gas, and environmental data
 - Outer Continental Shelf (OCS) Model
 - Details information for the OCS Regions and Planning Areas
 - Provides undiscovered technically recoverable resources (UTRR) for gas and oil
 - Allows user control to select region or planning area display of resources
 - Indicates resources by water depth
 - Allegheny National Forest Model
 - Display environmental data related to drilling in the Allegheny National Forest including well density and watershed boundaries
 - Future enhancements may include relationship of data to the Marcellus Shale,
 along with trends of data for roads and chemical analysis within the National Forest