

Advanced 3D Geophysical Imaging Technologies for Geothermal Resource Characterization

May 19, 2010

Principal Investigator: Greg Newman Presenter Name: Michael Fehler Organization: MIT

Track Name

Overview



Timeline

- 5/15/2010 - 5/14/2013; 0% complete

Budget

- Total project funding: \$3,031,554
- DOE share: \$3,031,554
- Funding received in FY09: \$0.
- Funding for FY10: \$750,226
- Iceland partners receiving own funding

Barriers

- Barrier A: Site selection and resource assessment
- Barrier B: Site characterization
- Barrier I: Images of fractures after stimulation

Partners

 Iceland GeoSurvey (ÍSOR); Lawrence Berkeley Laboratory; Massachusetts Institute of Technology; Reykjavík University

Relevance/Impact of Research



Project objectives

- Develop improved geophysical imaging method for characterizing subsurface structure, identify fluid locations, and characterize fractures
- Obtain the maximum amount of information from seismic, electromagnetic and gravity data by developing new joint inversion methodology
- Apply the new method to three sites
 - Improve methods by application to real data from differing environments
 - Demonstrate applicability of methods

Scientific/Technical Approach



- Four-steps for combined analysis
 - Individual analysis of geophysical datasets for 3 sites
 - Integrated interpretation
 - Iterative analysis using output of one method as input to another
 - Gravity -> CSEM/TEM/MT -> Seismic
 - Fully coupled acoustic inversion
 - Find appropriate approach for scaling resolution of methods
 - Fully coupled elastic inversion
- Analysis methods used at beginning
 - Double-difference tomography (DDT) using microearthquake sources
 - Gravity analyzed separately or using coupled gravity DDT
 - EM inversions for resistivity

Scientific/Technical Approach



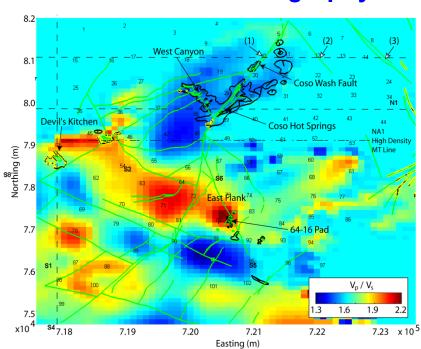
Three datasets to be analyzed

- Krafla volcano, Iceland
 - First Iceland Deep Drilling Project (IDDP) well
 - Collection of two new CSEM datasets
- Reykjanes-Hengill area, Iceland
 - Several producing geothermal fields
 - Collection of new seismic data
- Coso Hot Springs, USA
 - Producing geothermal field
 - Analyze existing data



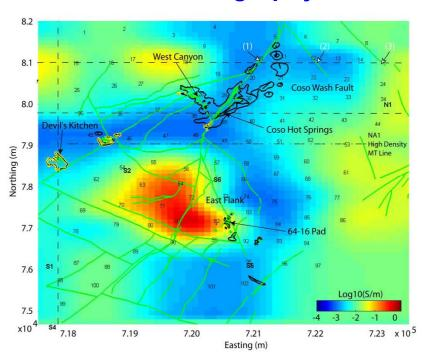
Analysis of Data from CosoHot Springs

Seismic MEQ Tomography



From Wu and Lees (2000)

MT Tomography



From Newman et al. (2008)

Accomplishments, Expected Outcomes and Progress

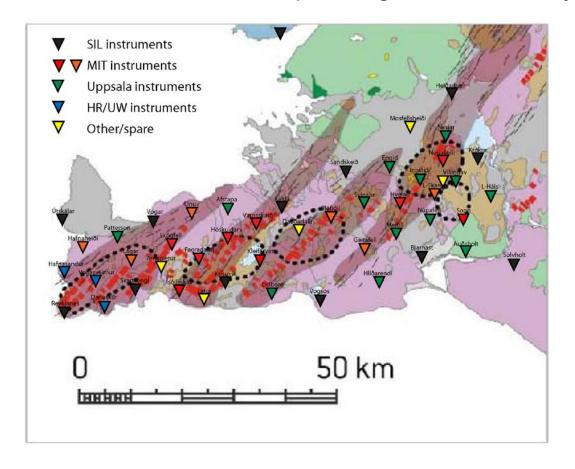


- Project kick-off meeting held May 11-12
 - Project participants from LBL, Reykjavík University, and MIT
 - Planned first phase of analysis
 - Planned seismic field work
- Existing datasets being gathered
- Seismometers being tested and prepared for shipping to Iceland for field deployment
 - Plan to deploy in summer 2010



Draft Seismic Deployment Plan

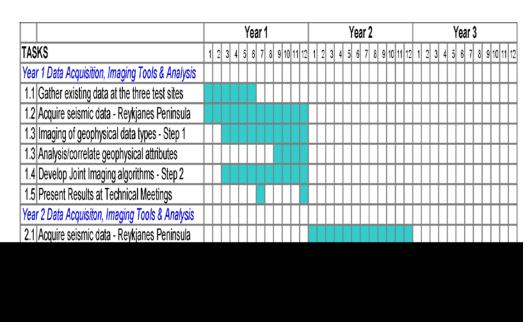
(some instruments have been operating for about one year)




Project Management/Coordination



- Project Management Plans
 - Plan regular face-to-face meetings among project participants
 - Next meeting proposed for Iceland in August
- Iceland collaborators obtaining funds for participation
 - RU obtained funding for student and some field work





Future Directions



- Initial data analysis plans agreed upon at May 11-12 project meeting
- Field deployment issues and plans finalized at May 11-12 meeting
- Datasets being gathered and shared
- Major technical challenge
 - Finding appropriate method for combining all types of datasets
 - Does Microearthquake data have sufficient resolution to compliment EM data?
 - Plan 4-step approach for progressing to full joint inversion

Summary



- Correctly-formulated joint inversion has the capability to combine differing datasets to maximize the information obtained about geothermal targets
 - Useful for geothermal exploration, site characterization, and reservoir assessment
- Newly-started project
- Funded as comprehensive Icelandic/USA cooperative project under the International Partnership for Geothermal Technology (IPGT) agreement
- Involves participation of two organizations from Iceland
 - funding from GEORG Program (GEOthermal Research Group) & partner cost-sharing